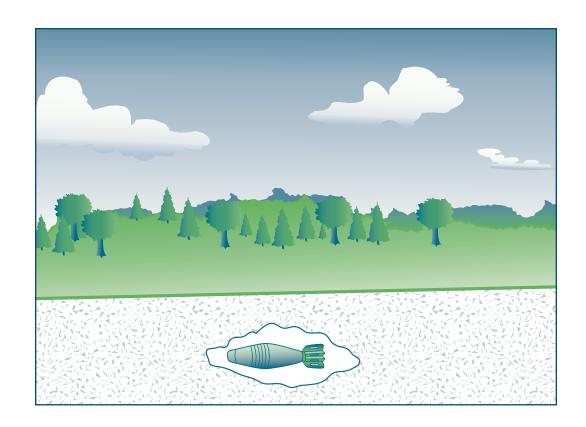


Technical/Regulatory Guidelines

Munitions Response Historical Records Review



November 2003

Prepared by Interstate Technology & Regulatory Council Unexploded Ordnance Team

ABOUT ITRC

Established in 1995, the Interstate Technology & Regulatory Council (ITRC) is a state-led, national coalition of personnel from the environmental regulatory agencies of some 40 states and the District of Columbia; three federal agencies; tribes; and public and industry stakeholders. The organization is devoted to reducing barriers to, and speeding interstate deployment of, better, more cost-effective, innovative environmental techniques. ITRC operates as a committee of the Environmental Research Institute of the States (ERIS), a Section 501(c)(3) public charity that supports the Environmental Council of the States (ECOS) through its educational and research activities aimed at improving the environment in the United States and providing a forum for state environmental policy makers. More information about ITRC and its available products and services can be found on the Internet at www.itrcweb.org.

DISCLAIMER

This document is designed to help regulators and others develop a consistent approach to their evaluation, regulatory approval, and deployment of specific technologies at specific sites. Although the information in this document is believed to be reliable and accurate, this document and all material set forth herein are provided without warranties of any kind, either express or implied, including but not limited to warranties of the accuracy or completeness of information contained in the document. The technical implications of any information or guidance contained in this document may vary widely based on the specific facts involved and should not be used as a substitute for consultation with professional and competent advisors. Although this document attempts to address what the authors believe to be all relevant points, it is not intended to be an exhaustive treatise on the subject. Interested readers should do their own research, and a list of references may be provided as a starting point. This document does not necessarily address all applicable heath and safety risks and precautions with respect to particular materials, conditions, or procedures in specific applications of any technology. Consequently, ITRC recommends also consulting applicable standards, laws, regulations, suppliers of materials, and material safety data sheets for information concerning safety and health risks and precautions and compliance with then-applicable laws and regulations. The use of this document and the materials set forth herein is at the user's own risk. ECOS, ERIS, and ITRC shall not be liable for any direct, indirect, incidental, special, consequential, or punitive damages arising out of the use of any information, apparatus, method, or process discussed in this document. This document may be revised or withdrawn at any time without prior notice.

ECOS, ERIS, and ITRC do not endorse the use of, nor do they attempt to determine the merits of, any specific technology or technology provider through publication of this guidance document or any other ITRC document. The type of work described in this document should be performed by trained professionals, and federal, state, and municipal laws should be consulted. ECOS, ERIS, and ITRC shall not be liable in the event of any conflict between this guidance document and such laws, regulations, and/or ordinances. Mention of trade names or commercial products does not constitute endorsement or recommendation of use by ECOS, ERIS, or ITRC.

Munitions Response Historical Records Review

November 2003

Prepared by
The Interstate Technology & Regulatory Council
Unexploded Ordnance Team

Copyright 2003 Interstate Technology & Regulatory Council

ACKNOWLEDGEMENTS

The members of the Interstate Technology & Regulatory Council (ITRC) Unexploded Ordnance Team wish to acknowledge the individuals, organizations, and agencies that contributed to this technical and regulatory guidance document.

The Unexploded Ordnance Team effort, as part of the broader ITRC effort, is funded primarily by the U.S. Department of Energy. Additional funding and support has been provided by the U.S. Department of Defense and the U.S. Environmental Protection Agency. ITRC operates as a committee of the Environmental Research Institute of the States (ERIS), a Section 501(c)(3) public charity that supports the Environmental Council of the States (ECOS) through its educational and research activities aimed at improving the environment in the United States and providing a forum for state environmental policy makers.

The team recognizes the following states' support of team leadership and guidance preparation:

- Colorado Department of Public Health and Environment: Jeffrey Swanson, Team Co-Leader
- Alaska Department of Environmental Conservation: Jennifer Roberts, Team Co-Leader
- California Department of Toxic Substances Control: Nicole Sotak, Laurie Racca, and Jim Austreng
- Utah Department of Environmental Quality: David Larsen
- Washington Department of Ecology: Christopher Maurer

The team also recognizes the exceptional contributions from Jim Pastorick, Geophex UXO, Ltd., who contributed his time, effort, and extensive experience to shaping this document; Ted Henry, Theodore J. Henry Consulting, for contributing a community stakeholder perspective to this document; and Richard Mach, Naval Facilities Engineering Command, for reviewing various drafts of this document and taking the time to provide comments on each draft. We also thank Stacey Kingsbury, the team's ITRC Program Advisor, and the following team members who participated in meetings and conference calls related to this document: Mark Bonsavage, Naval Facilities Engineering Command, Southwest Division; Jim Dawson, Concurrent Technologies Corporation; Sue Gray, Sky Research, Inc.; Aimee Houghton, Center for Public Environmental Oversight; Marshall Nay, Northrup Grumman; Mark Harding, MMR Citizens Advisory Council; George Robitaille, U.S. Army Environmental Center; Wayne Saunders, Booz Allen Hamilton; Col. John Selstrom, ODUSD (I&E); Dennis Teefy, U.S. Army Environmental Center; Cindy Turlington, Navy Munitions Response Program; and Bill Veith, U.S. Army Engineering and Support Center, Huntsville.

Lastly, thanks to Jeff Swanson, team co-leader, and Nicole Sotak, committee chair, for their many hours researching, reviewing drafts, and planning conference calls and meetings. Without their effort, leadership, common sense, and coordination, this guidance document would not have been possible.

EXECUTIVE SUMMARY

This document is intended to serve as a guide for regulators, stakeholders, and others involved in oversight or review of munitions response historical records review (MR HRR) projects on munitions response sites. Given that historical research can be the basis for subsequent site investigation and remediation decisions, the completeness of the historical records review is a critical component of the munitions response process.

The goals of this document are as follows:

- educate state regulators and other stakeholders on the purpose, content, and terminology of MR HRRs;
- provide a uniform technical approach and useful tools that are compatible with any regulatory framework or authority for reviewing MR HRRs; and
- communicate state regulator expectations to those planning, initiating, and executing MR HRRs.

In most instances, an initial historical records review is conducted early in the munitions response process. The historical records review helps ensure the proper collection, analysis, and documentation of historical information pertaining to property potentially impacted by munitions-related activities. Historical research may indicate that a munitions response may be required to address potential hazards on these sites. Alternatively, historical research may establish that military munitions-related activities were never conducted on the property and, therefore, that no further action is warranted.

Although the military services and the Department of Defense's programs vary somewhat in the approach and timing for historical records review, regulators need to be able to evaluate the adequacy of historical research. An understanding of the various processes involved in the historical records review process, including the variability in historical evaluations from site to site, will enable regulators and others to effectively evaluate these historical reviews.

TABLE OF CONTENTS

EXECUTIVE SUMMARY	iii
 1.0 INTRODUCTION 1.1 Terminology Used in this Document 1.2 The Role of Historical Records Review in the Military Munitions Response Programment 	2
1.3 DoD's Military Munitions Response Program	4
2.0 BUILD THE MR HRR TEAM	8
2.1 Identifying Potential Team Members	
2.2 Invitation to Participate	
2.3 Communication	
2.4 Classified Historical Munitions Documents	13
3.0 PLAN THE PROJECT	14
3.1 Initial Identification of an MRS	
3.2 Establishing MR HRR Objectives	15
3.3 Planning and Performing an Initial Site Visit	
3.4 Developing an MR HRR Work Plan	16
3.5 Developing MR HRR Data Quality Objectives	
3.6 Developing a Preliminary Conceptual Site Model	21
4.0 CONDUCT THE RESEARCH	24
5.0 ANALYZE AND INTERPRET THE DATA	26
5.1 Reviewing the Data	
5.2 Gap Analysis	27
5.3 Uncertainty Analysis	27
5.4 Peer Review	
5.5 Updating the Conceptual Site Model	28
6.0 REPORT THE RESULTS	29
7.0 REFERENCES	31
LIST OF TABLES	
Table 2-1. Examples of technical expertise available for MR HRR teams	9
Table 2-2. Stakeholder roles and interests in the MR HRR process	
Table 3-1. Example of tabular CSM data	
Table 5-1. MR HRR data items and their relevance	

LIST OF FIGURES

Figure 1-1. Munitions Response Historical Records Review process	
Figure 3-2. Preliminary graphic CSM for an example artillery range	
APPENDICES	
APPENDIX A. Acronyms APPENDIX B. Potential MR HRR Information Sources APPENDIX C. Record Groups Used by the National Archives APPENDIX D. MR HRR Data Management Form APPENDIX E. MR HRR Review Checklist APPENDIX F. ITRC Contacts, Fact Sheet, and Product List	

MUNITIONS RESPONSE HISTORICAL RECORDS REVIEW

1.0 INTRODUCTION

This technical and regulatory guidance is intended for reviewers of munitions response (MR) historical records review (HRR) documents on other than operational ranges. Specifically, this document provides guidance for evaluating the adequacy of an MR HRR of property known or suspected to require a munitions response.

To achieve this purpose, the goals of this guidance document are as follows:

- educate state¹ regulators and other stakeholders on the purpose, content, and terminology MR HRRs;
- provide a uniform technical approach and useful tools that are compatible with any regulatory framework or authority for reviewing MR HRRs; and
- communicate state regulator expectations to those planning, initiating, and executing MR HRRs.

The proper collection, analysis, and documentation of historical information provide the basis for the MR site investigation and remediation process. National, state, and local attention has increasingly focused on this review because it is the first step in evaluating the potential for hazards resulting from munitions-related activities. Although the military services and U.S. Department of Defense (DoD) programs vary somewhat in their approaches and timing for these evaluations, an understanding of the various processes involved in conducting and documenting historical research will enable a reviewer or regulator to evaluate the adequacy of any MR HRR performed on a project of interest, regardless of regulatory framework used or military service conducting the MR HRR.

A high-quality, well-documented MR HRR assists site managers, regulators, and stakeholders in making confident, informed decisions concerning future site investigation and remediation work. MR HRR results may indicate that high volumes of munitions were used or that other munitions-related activities (e.g., storage, munitions demilitarization) were extensively conducted on the site. Alternatively, the MR HRR may establish that military munitions-related activities never occurred on the site and, therefore, that no further action is warranted.

Initially, a solid foundation of historical data can serve as the basis for identifying both a facility and individual sites within a facility as potentially containing munitions and explosives of concern. As the munitions response progresses, additional historical information may become available. Project decision makers can use this additional historical information to refine the actions required to improve the effectiveness and efficiency of the munitions response. However,

¹Throughout this document, the term "state" refers to all regulatory entities having the general regulatory responsibilities of states, including U.S. territories and commonwealths.

incomplete or inaccurate historical data can cause the munitions response to be less effective and result in unknown hazards remaining on the site after the munitions response is completed.

1.1 Terminology Used in this Document

The terminology of DoD's Military Munitions Response Program (MMRP) is changing at this writing and may continue to do so. Although not fully promulgated by DoD, new standardized terminology is imminent. This document will use the following terms, which are expected to be adopted by DoD in the near future:

• Discarded military munitions (DMM)—Military munitions that have been abandoned without proper disposal or removed from storage in a military magazine or other storage area for the purpose of disposal. The term does not include unexploded ordnance (UXO), military munitions that are being held for future use or planned disposal, or military munitions that have been properly disposed of consistent with applicable environmental laws and regulations. (10 U.S.C. §2710 [e] [2]).

Readers of this and other documents concerning MR should be aware of the following formerly used terminology:

"OEW" (ordnance and explosive waste) predates "OE" (ordnance explosives), which has been replaced by "MEC" (munitions and explosives of concern) and has the same definition.

- Military munitions—All ammunition products and components produced for or used by the armed forces for national defense and security, including confined gaseous, liquid, and solid propellants, explosives, pyrotechnics, chemical and riot control agents, smokes, and incendiaries, including bulk explosives and chemical warfare agents, chemical munitions, rockets, guided and ballistic missiles, bombs, warheads, mortar rounds, artillery ammunition, small-arms ammunition, grenades, mines, torpedoes, depth charges, cluster munitions and dispensers, demolition charges, and devices and components thereof.²
- Munitions constituents (MC)—Any materials originating from unexploded ordnance, discarded military munitions, or other military munitions, including explosive and nonexplosive materials, and emission, degradation, or breakdown elements of such ordnance or munitions (10 USC §2710 [e] [4]).

² 40 CFR §260.10 defines "military munitions" as all ammunition products and components produced or used by or for the U.S. Department of Defense or the U.S. Armed Services for national defense and security, including military munitions under the control of the Department of Defense, the U.S. Coast Guard, the U.S. Department of Energy (DOE), and National Guard personnel. The term "military munitions" includes confined gaseous, liquid, and solid propellants, explosives, pyrotechnics, chemical and riot control agents, smokes, and incendiaries used by DoD components, including bulk explosives and chemical warfare agents, chemical munitions, rockets, guided and ballistic missiles, bombs, warheads, mortar rounds, artillery ammunition, small-arms ammunition, grenades, mines, torpedoes, depth charges, cluster munitions and dispensers, demolition charges, and devices and components thereof. Military munitions do not include wholly inert items, improvised explosive devices, and nuclear weapons, nuclear devices, and nuclear components thereof. However, the term does include nonnuclear components of nuclear devices, managed under DOE's nuclear weapons program after all required sanitization operations under the Atomic Energy Act of 1954, as amended, have been completed.

- Munitions and explosives of concern (MEC)—Distinguishes specific categories of military munitions that may pose unique explosives safety risks: (a) unexploded ordnance, as defined in 10 USC §2710 (e) (9); (b) discarded military munitions, as defined in 10 USC §2710 (e) (2); or (c) explosive munitions constituents (e.g., TNT, RDX) present in high enough concentrations to pose an explosive hazard.
- Munitions response—Response actions, including investigation, removal, and remedial
 actions to address the explosives safety, human health, or environmental risks presented by
 unexploded ordnance, discarded military munitions, or munitions constituents.
- Munitions Response Area (MRA)—Any area on a defense site that is known or suspected to contain unexploded ordnance, discarded military munitions, or munitions constituents. An MRA comprises one or more munitions response sites.
- Munitions Response Site (MRS)—A discrete location within a Munitions Response Area that is known to require a munitions response.
- Operational range—A military range currently used for range activities or a military range (a) not currently being used but still considered by the DoD component to be a range area; (b) under the jurisdiction, custody, or control of DoD; and (c) not put to a new use incompatible with range activities (10 USC §2710 [e] [5]). Operational ranges include the areas formerly known as active and inactive range areas.

1.2 The Role of Historical Records Review in the Military Munitions Response Program

Numerous regulatory and technical issues surround the investigation and environmental restoration of other than operational ranges at current and former DoD installations. To protect human health and the environment and support future beneficial land use, the resolution of these issues normally requires interaction among DoD, multiple regulatory authorities, and other stakeholders.

In most instances, an initial MR HRR is conducted early in the MR process. Examples of environmental documents that could include historical research aspects include installation operational histories, Base Realignment and Closure (BRAC) Environmental Baseline Surveys, and Archives Search Reports (ASRs) and Preliminary Assessments (PAs).

Some initial historical reviews may be cursory reviews that are not intended to be an all-inclusive, exhaustive review of available historical records. Such reviews are usually intended to provide enough information to identify areas that require an immediate response or to prioritize the site for the next step in the munitions response.

When scoping detailed investigations of an MRS, any initial historical research should be reviewed to determine whether additional research is warranted. It is critically important to recognize the potential limitations of many initial historical reviews. The historical research may not be exhaustive and may not have identified all potential munitions sites or hazards. In many

cases, additional historical research may be needed during a detailed site investigation either across the entire facility or targeted to address specific issues, operations, or areas on the facility.

As the munitions response progresses at a site, specific questions or data gaps can arise that are best addressed by further historical research. Thus, historical records review is a tool to be used throughout the entire munitions response process.

1.3 DoD's Military Munitions Response Program

In September 2001, DoD established the Military Munitions Response Program within the Defense Environmental Restoration Program (DERP) to address UXO, discarded munitions, and munitions constituents used or released in support of military readiness on MMRP sites. DoD established the management structure and initial program requirements for the MMRP in "Management Guidance for the Defense Environmental Restoration Program." In addition to defining the essential requirements for responses at its MMRP sites, DoD

- established a requirement to identify through an inventory, to be completed by September 30, 2002, all locations other than operational ranges that require a military munitions response;
- defined how to use the new Program Element established for military munitions response;
- defined the data elements necessary to develop credible cost estimates and support the MMRP; and
- established the requirement to identify, characterize, track and report data on military munitions and military munitions responses in a manner that is compatible with the Installation Restoration Program (IRP) and which supports inclusion in the Restoration Management Information System (RMIS).

In addition to developing a munitions response inventory, DoD is developing an MMRP Site Prioritization Protocol. This protocol is being developed in response to a provision in the fiscal year 2002 National Defense Authorization Act amending the Defense Environmental Restoration Program (10 USC §2701 et seq.) that requires DoD to

...develop, in consultation with representatives of the States and Indian Tribes, a proposed protocol for assigning to each defense site a relative priority for response activities related to unexploded ordnance, discarded military munitions, and munitions constituents based on the overall conditions at the defense site. After public notice and comment on the proposed protocol, [DoD] is to issue a final protocol and apply the final protocol to all defense sites listed on the inventory....

The development of DoD's munitions response inventory and the prioritization protocol will provide additional organization and structure to the identification and investigation of MRSs nationwide. The munitions response inventory and prioritization will likely identify numerous sites with limited information concerning historical munitions use or potential hazards.

The military services differ somewhat in their approaches to executing the MMRP, which somewhat complicates describing the MR HRR process. Brief descriptions of the military services' MMRP and their approach to MR HRR are provided below.

1.3.1 U.S. Army Corps of Engineers

The Army is the Executive Agent for DoD's Formerly Used Defense Sites (FUDS)³ program. The U.S. Army Corps of Engineers (USACE) executes the FUDS program for the Army and investigates—and, when appropriate, performs required responses to address—contamination resulting from former DoD use of FUDS. Because many FUDS have been inactive for long periods of time, often little is known about potential hazards on many of these sites.

At the request of an installation, the USACE may also implement munitions responses on MRSs that are located on installations realigning or closing under BRAC or on active installations on other than operational ranges. In this instance, USACE provides technical support services to the

installation. For example, USACE has produced several ASRs at BRAC installations in support of BRAC Environmental Baseline Surveys.

Archive Search Reports are an MR HRR process developed by USACE. A USACE ASR is an initial HRR typically conducted at FUDS with the potential for munitions contamination The purpose of this records search is to locate and retrieve sufficient information related to the presence and use of military munitions at the site to determine program eligibility. Specialists from the USACE St. Louis and Rock Island Districts perform record reviews, conduct personal interviews, and perform site visits to gather information for documentation to be incorporated into the ASR. When evidence of military munitions use is found, it is documented in the ASR. This serves as initial documentation of the FUDS as an MRS. If the ASR documents that munitions-related activities did not occur at the site, it may be proposed for elimination from the MMRP.

Non-DoD Munitions Response Projects

Although the vast majority of munitions responses are funded and managed by DoD, other agencies, such as the Department of Energy and Bureau of Land Management, may lead a munitions response cleanup.

Civilian entities are also managing and funding munitions responses at a limited number of sites. Examples include the Tourtelot site in Benicia, California and portions of the former Lowry Bombing and Gunnery Range in Aurora, Colorado. At both sites a land developer is performing the munitions response.

In the case of civilian-funded and -managed munitions responses, it is recommended that the project managers formally determine the regulatory framework that will be followed and that the MR HRR be documented appropriately.

In the event the ASR documents that a site may contain MEC, additional, more exhaustive historical investigation may be required. In this case, additional historical information will typically be documented in the subsequent project investigation documents such as the PA, Site Inspection (SI), Remedial Investigation (RI), Feasibility Study (FS), Engineering

_

³ FUDS are defined as real property that was formerly owned by, leased by, possessed by, or otherwise under the jurisdiction of the Secretary of Defense or the Components (including governmental entities that are the legal predecessors of DoD or the Components) and those real properties where accountability rested with DoD but where the activities at the property were conducted by contractors (i.e., government-owned, contractor-operated properties) that were transferred from DoD control prior to October 17, 1986. The status of a site as a FUDS is irrespective of current ownership or current responsibility within the federal government.

Evaluation/Cost Analysis (EE/CA), or RCRA [Resource Conservation and Recovery Act] Facility Assessment (RFA).

It is USACE policy to provide the draft ASR to regulators, property owners, and, when appropriate, to other stakeholders for review and comment. Additional information about the site received from this review process is added to the ASR before it becomes final.

1.3.2 U.S. Navy (Including Marine Corps)

The Navy is responsible for addressing all MMRP activities on Navy and Marine Corps active and BRAC installations. Thus, Navy MRSs are on installations that are active or were recently

active. Accordingly, information about Navy MRSs is usually more current than information about FUDS.

The Navy currently follows the Comprehensive Environmental Response, Compensation and Liability Act (CERCLA) process for its MRSs and the information gathered during the MR HRR is documented in the PA. Subsequent historical information discovered after issuance of the PA is included in the appropriate CERCLA document such as the SI, RI/FS, MR project work plans, or record of decision (ROD).

The Marine Corps has completed comprehensive ASRs on ten installations.

1.3.3 U.S. Air Force

The U.S. Air Force has a similar MR mission and follows a process that is very similar to that previously described for the U.S. Navy.

1.4 Document Organization

This document provides information on how the MR HRR process works (see Figure 1.1), how it fits into the overall planned munitions response, and how to review historical research for completeness and accuracy. This information is contained in the following chapters of this document:

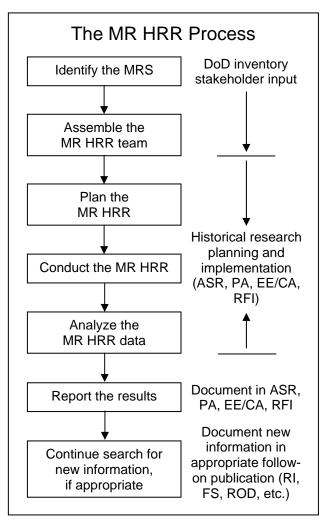


Figure 1-1. Munitions Response Historical Records Review process.

- Chapter 2, "Build the MR HRR Team," describes how to identify the members of the team and the roles of the various team members in developing and evaluating the MR HRR. Established at this early stage of the munitions response, this team continues to work together through the various phases of the munitions response.
- Chapter 3, "Plan the Project," describes the basis for planning the MR HRR, including developing project investigation goals and data quality objectives.
- Chapter 4, "Conduct the Research," describes how the actual research is performed and documented through implementation of the MR HRR plan.
- Chapter 5, "Analyze and Interpret the Data," describes how the information acquired during the MR HRR is reviewed, selected for relevance, and documented.
- Chapter 6, "Report the Results," describes how the MR HRR is organized and documented and provides tips for reviewers of MR HRR documents.

2.0 BUILD THE MR HRR TEAM

This section describes the MR HRR team, identification of team members, and the roles of the various team members in conducting and reviewing an MR HRR.

Conducting a, MR HRR requires a skilled and diverse team, typically composed of project managers, technical experts, and a review team. Project management is responsible for overall scoping of the project and direction of the technical team. Technical experts conduct the research, analyze the data, and document the results. The review team provides feedback to the project management and technical team during the project.

DoD should involve regulators and, when appropriate, non-DoD federal land managers in the MR HRR as early as possible so that they can help guide the project, including building the MR HRR review team.

2.1 Identifying Potential Team Members

The technical team's roles are to physically conduct the research and to provide subject matter expertise for the project. The team is composed of researchers and various subject matter experts assembled to facilitate the efficient research into the unique history of each MRS. The size and composition of the technical team varies by project depending on the anticipated amount, type, and complexity of the research to be conducted, as well as the specific objectives established for the MR HRR project.

The unique composition of each technical team should be discussed during the scoping of the project. Some types of expertise are routinely required for most MR HRRs, and others are used only to address specific, narrowly scoped issues. For example, local and military historians are commonly involved in many MR HRR projects, whereas chemical safety specialists become involved only in projects with specific chemical munitions concerns. The technical team is dynamic and may change as the project progresses and research needs evolve.

The review team's role is to provide the opportunity for regulatory and stakeholder participation in the MR HRR project. The review team is composed of project management, regulators, federal land managers, and other stakeholders. Again, due to the wide variety and diversity in historical research projects, the composition of review teams varies. However, early and meaningful stakeholder involvement facilitates the ultimate acceptance of the MR HRR results. It is recommended that the review team be both diverse and inclusive.

In a thorough planning process, it is important to consider the skill sets of those conducting the MR HRR in light of the suspected activities of the site. Any preexisting knowledge available regarding the site should be used when identifying potential team members. This information and the rationale for building the MR HRR technical and review teams should be clearly documented in the MR HRR project records.

2.1.1 Technical Expertise

Recreating a living military history for a munitions response site can be a complex process. The technical expertise of the experts conducting an MR HRR should match the complexity of the project.

Records that may need to be researched include a variety of military documents, such as technical reports, training records, supply logs, and aerial photos. These documents are uniquely military and may not be meaningful without the appropriate background and training. Additionally, other records that may need to be searched often exist outside these military sources and can include real estate records, industrial records, and scientific journals. Table 2-1 identifies examples of technical expertise that should be considered for potential incorporation into the MR HRR technical team.

Table 2-1. Examples of technical expertise available for MR HRR teams

Support category	Source	Technical expertise
Military historian	U.S. Army Ordnance Center and	Knowledgeable in past military
	School	activities, including research, testing,
		and training activities that occurred
		over time
Local historian	Historical society, local	Knowledgeable of past activities in
	universities	local area, which may include past
		military activities; have access to
		useful historical documentation (e.g.,
		newspapers)
Archivist	Library, museum or university	Versed in records sources and record
		keeping for historical activities
Mapping/GIS specialist	Various	Able to integrate past records with
		current geographical tools to
		pinpoint areas of potential interest
Aerial photo specialist	EPA's Environmental	Specialize in analyzing aerial photos
	Photographic Interpretation	for evidence of ground activities that
	Center, USACE Topographic	may be associated with the release of
	Engineering Center, National	hazardous materials and UXO
	Imagery and Mapping Agency	
Munitions management		Trained in the identification of
and explosives	Explosives Safety Board,	munitions with regard to explosive
specialist or chemical	military service munitions	configuration and type of fill; also
safety specialists	managers and safety centers	responsible for safe dispositions of
		such items
Community	Contractors and nonprofit groups	Specialize in conducting outreach to
involvement		identify veterans and other
		individuals for subsequent interviews

The types of training and munitions-related activities suspected to have been conducted at a site influence the type of records that will need to be reviewed and the location of such records. For example, records for a range used for research, development, testing, and evaluation differ from those associated with munitions production or demilitarization facilities. Similarly, potential contaminants of concern may also differ based on the suspected activities that were or may have been conducted at the site. This kind of information will influence the technical team composition.

2.1.2. Project Stakeholders

A variety of federal, state, tribal or local government representatives and other stakeholders should be invited to participate on the review team. Stakeholder participation on the review team will help to ensure the completeness of the research and can increase the likelihood of the acceptance of the MR HRR results.

A "stakeholder" can be defined in the broadest terms possible, meaning that everyone with a stake in the process is, in fact, a stakeholder. Stakeholders for a given site include everyone from the potentially responsible party and the state regulator to the

An Example of Team Assessment: Photographic Interpretation

In evaluating a WW I—era range such as Spring Valley in Washington, D.C., expert interpretation of aerial photos is an important component of the research process. The MR HRR team for such a site requires technical support skilled in identifying ground scars that may have been pits or trenches used during research, development, testing, and evaluation of munitions and munition filler.

The adequacy of the team and the acceptance of its findings depends on

- the presence or absence of such skills on the team.
- team members' understanding of the photo analysis process,
- early identification of stakeholder support and concerns regarding assessment process to be applied,
- the process for addressing uncertainty associated with approach, and
- clear conveyance of the assessment and decision processes in final report.

Addressing these points proactively positively affects stakeholder support of the MR HRR findings, trust of subsequently released information and outreach efforts, and acceptance of proposed field investigative approaches based on the records research.

neighborhood association adjacent to the site. While some stakeholder groups have financial or regulatory responsibility and liability, these criteria should not be the only defining factors in developing the MR HRR review team. Any group that expresses a clear interest and commitment to the process is a stakeholder and should be considered in the MR HRR process.

Table 2-2 provides examples of potential MR HRR review team members and broad stakeholder groups and their respective responsibilities and interests. This is only a representative sampling of stakeholder types, team representatives, and their potential roles and interests; stakeholders and their respective roles differ from site to site and must be identified through site-specific efforts. If a community advisory group such as a Restoration Advisory Board (RAB) has been established, it should be consulted regarding review team composition. Additional outreach to other potential stakeholders may also be necessary.

Table 2-2. Stakeholder roles and interests in the MR HRR process

Table 2-2. Stakeholder roles and interests in the MR HRR process		
Stakeholder category	Team examples	Roles and interests
DoD representative	Army, Air Force, Navy, Marines, USACE	Provides project leadership and ensures successful completion of project objectives.
State agencies	State environmental agencies, state historical preservation office	Enforce applicable state laws and regulations in protection of human health and the environment, areas of historical significance, etc.
Federal environmental and land management agencies	EPA regional staff, U.S. Fish and Wildlife Service, U.S. Forest Service, Bureau of Land Management	Manage federal lands, protect natural resources, and enforce federal standards in protecting health and the environment.
Tribal government	Tribal chairman, governor, or chief; tribal council; tribal historic preservation officer; environmental project manager	Indian tribes are individual sovereign nations that have signed treaties and/or are recognized by the federal government. This unique relationship affords them consultation rights unavailable to other groups and the full protection of all applicable federal and state historic preservation laws. Efforts to address environmental contamination where American Indian concerns may exist are conducted through a government-to-government consultation process. Federal laws mandate contacting local tribal nations immediately when the planning process begins and consulting with them often when traditional cultural and religious significance has been attached to property within the project area.
City and county agencies	Department of Public Works, Department of Heath, etc.	Ensure safe water supplies, local public health, etc.
Land owners	Industrial, commercial, residential	Concerned with property value, liability, and health issues; control right of access to property during investigation and cleanup.
Community	Restoration Advisory	Provide cross section of community perspectives
advisory	Boards, citizen advisory	regarding local concerns and how they may relate to
boards	boards	the cleanup of military contamination.
Nonprofit organizations	Local environmental groups, local churches, community organizations	Active in a variety of health and environmental issues, often politically active.
Individual residents	Tenants and neighbors of properties under investigation	May possess useful knowledge of past and/or current land use, recovered material, etc.

2.2 Invitation to Participate

Once the identification of potential team members has been completed and evaluated, project management should invite these people to participate in the MR HRR process. While many invited stakeholders decline to participate due to time or financial constraints, inviting a spectrum of entities adds to the defensibility of the project on both technical and participatory levels. It also builds support for the project down the road and can uncover sources of information that may have been otherwise overlooked.

2.3 Communication

As in any working process involving multiple entities, balancing diversity of perspectives is important. Setting up clear goals, establishing appropriate communication mechanisms, and delineating acceptable opportunities for input helps establish an inclusive, effective, and efficient process. It is also important to recognize the distinction between partnering and stakeholder involvement and regulatory approval authorities. The states and EPA are ultimately responsible for regulatory approvals.

2.3.1 Roadmap for Process

A key step in keeping the team focused and productive is developing a roadmap for development and execution of the MR HRR. The box at right presents example steps in such a roadmap. Maintaining flexibility to meet diverse needs and communicating with team members regarding financial, schedule, and political constraints are the cornerstones of developing an inclusive, cost-effective process.

Developing a Roadmap for MR HRR Process Development

- 1. Hold the initial team meeting:
 - a. Discuss the scope of the project.
 - b. Identify stakeholder concerns.
 - c. Present the process for team function, work plan development, and research execution.
 - d. Discuss other needed or interested members.
 - e. Obtain feedback on above from participating stakeholders.
 - f. Develop follow-up action items with names of individuals taking the leads and date and location of next meeting.
- 2. Circulate feedback and selected team structure, communication approaches and next steps.
- 3. Develop MR HRR work plan, including clear decision matrices through identified team process and feedback loops.
- 4. Execute MR HRR research, data evaluation, and report development.
- 5. Provide draft report for stakeholder (MR HRR Review Team?) review.
- 6. Address comments in collective process agreed to at the beginning of the process.
- 7. Provide final MR HRR report for inclusion in the information repository.

2.3.2. Mechanisms for Communication

Working bodies with excellent individual skill sets can function very poorly as a unit if communication issues are not addressed early in the process. For instance, some stakeholders may have the time only to observe and simply want to be kept informed, while others may request a more direct role in work plan development and the decision-making process.

Identifying these different needs early and developing the mechanisms to meet them are crucial in maintaining transparency and support for the project. The more transparent the research process, the more likely that technical inadequacies and nontechnical hurdles will be avoided, improving stakeholder perception and, thus, acceptance of the final report.

Communication tools for simple information distribution include newsletters, e-mail updates, Web pages, and working meeting minutes. For stakeholders wanting more detailed involvement, two-way communication tools such as the following may be necessary:

- public meetings hosted by the MR HRR team,
- presentations of progress at local meetings hosted by others, and
- invitations to stakeholders to observe or participate in working meetings.

Using such two-way communication tools not only keeps participating stakeholders informed and involved, but also helps ensure the necessary feedback loops to keep the project on course. At sites with community involvement plans, the plan should be consulted for specifics on mechanisms for communication with stakeholders.

Feedback loops for active team members and those observing the process provide vital mechanisms for progress review and stakeholder input. For example, drafts of progress reports and the MR HRR report itself should be distributed to stakeholders, with comments being incorporated or resolved through clear explanation and subsequent discussion. Reviewers of MR HRR documents should be able to identify where these feedback loops were implemented.

2.4 Classified Historical Munitions Documents

Some historical records regarding munitions-related activities may contain classified or sensitive information. It is not uncommon for information generated decades ago to remain classified. Persons reviewing classified historical records must have the appropriate security clearance. The team may not have direct access to classified documents or information; however, the existence of classified or otherwise restricted information regarding an MRS and how such classified information was addressed should be clearly documented and discussed, to the extent possible and in an unclassified manner, with the team.

If classified information is uncovered during an MR HRR, it is critical that the team discuss options for handling classified information. Many times, similar information is available from nonclassified sources. In such cases, the person reviewing the classified information should confirm that no new information is available in the classified documents. When possible, an unclassified summary of relevant information should be developed for review and/or a request for declassification of the information should be requested. Issues associated with the declassification of historical records are beyond the scope of this document.

3.0 PLAN THE PROJECT

This section describes important considerations when planning an MR HRR project:

- making the initial identification of the site;
- establishing the project objectives for the MR HRR;
- planning and performing the initial site visit, if necessary;
- developing the MR HRR project work plan;
- developing data quality objectives (DQOs); and
- developing a preliminary conceptual site model (CSM).

3.1 Initial Identification of an MRS

The munitions response site must be identified based on credible evidence that military munitions-related activities occurred at the site. The DoD components identify MRSs on BRAC and active installations. The U.S. Army Corps of Engineers identifies FUDS.

As a result of a congressional mandate, DoD is conducting a comprehensive inventory of MRSs. DoD's initial munitions response inventory—which DoD is reconciling with the states, tribes, EPA, and other federal land managers—was reported in DoD's Fiscal Year 2002 Annual Report to Congress. DoD intends to update the initial munitions response inventory in subsequent annual reports to Congress. It should be noted that identifying all possible FUDS continues to be a DoD challenge.

As state regulators have become more involved in the oversight of munitions responses, it has become more common for states, tribes, and federal land managers to identify potential MRSs. Several states are performing at least a limited preliminary investigation when

DoD recognizes approximately 24 FUDS potentially contaminated with military munitions in the state of New Jersey that may require a munitions response; however, the State of New Jersey believes that there may be as many as 38 such sites.

The State of New Jersey is conducting preliminary research into these potential sites to determine whether enough evidence exists to recommend DoD evaluation for inclusion of these sites in its FUDS program.

credible evidence of a potential new MRS is found. As DoD completes its munitions response inventory and reconciles it with the states, tribes, EPA and other federal agencies, the need for such actions will decrease.

A key issue at this early investigation stage is identifying sites that pose an immediate threat to human health or the environment based on either munitions-related activities that occurred at the MRS, discoveries of MEC, or incidents involving MEC. Under the MMRP Site Prioritization Protocol proposed by DoD as a federal rule, all MRSs will be objectively assigned a relative priority based on the explosive safety hazards, chemical agent hazards, and environmental risk at the site.

The first step in identifying sites potentially contaminated with MEC is to examine the title of the property and attempt to determine whether the site is—or was formerly—owned by, leased to, or otherwise possessed by or under the jurisdiction of DoD. This determination can then be followed by additional research of historical records to attempt to determine the past use of the facility, whether military munitions-related activities occurred at the site, and whether any munitions response has been performed in the past. It should be noted that not all FUDS

necessarily require a munitions response. For example, Cameron Station in Alexandria, Virginia, a former Army logistics facility recently closed under BRAC, is already being reused as a major residential area. It did not require a munitions response because no military munitions-related activities that could result in the presence of MEC occurred there.

Because some military munitions-related activities (e.g., unauthorized disposals, unauthorized burial of munitions, maneuvers) are not well documented, these types of hazards may not be discovered for years. It is important to recognize that additional MR HRR efforts may be required at any point during the munitions response process.

There is always the possibility that some types of MEC involvement will not be identified during the MR HRR. Even a thorough MR HRR process cannot eliminate the possibility of unexpected discoveries.

For example, at a National Guard site in Colorado, the historical site information indicated that the range had been used for weekend training of local guardsmen on field artillery (155-mm and 8-inch guns). Later, several 3.5-inch rocket warheads and rocket motors were found, indicating that the Guard had also conducted rocket training at the site. The area with rockets was added to the conceptual site model, and plans were made to investigate the remainder of the site for other undocumented munitions-contaminated areas.

3.2 Establishing MR HRR Objectives

MR HRR objectives should be developed once a site is known or suspected to require a munitions response. Examples of such objectives include the following:

- Determine the boundaries of the overall installation or MRS.
- Determine site owners and uses.
- Determine the types of military munitions-related activities that occurred at the site.
- Determine the configuration, types, and general location of military munitions potentially present on the site.
- Determine whether a time-critical response action may be required.
- Identify likely locations of military munitions-related activities (e.g., former ranges or target areas, demilitarization points, storage or transfer sites).
- Establish the approximate dates that munitions-related activities occurred at the various identified locations.
- Document background information including climate, weather extremes and rainfall, geology, topography, vegetation, and current site use.
- Identify any known site-specific gaps and or needs.

3.3 Planning and Performing an Initial Site Visit

An initial site visit is generally required for FUDS. Because there may be so little known about the site and/or the surrounding area, a brief initial site visit can be helpful in developing a general understanding of the site and determining whether military munitions-related activities occurred at the site. The site visit may also help determine whether a time-critical response is needed.

Because of the lack of information on many of the older sites, it is usually helpful to have some basic historical documents, such as historical maps of a former military base identifying areas

used for training and administration, available for use during the initial site visit. If the site visit is to a FUDS on private property, the property owner must be contacted to provide permission prior to entering the site. If the FUDS is on public property, the appropriate official(s) should be notified.

The following are examples of the types of information typically gathered on an initial site visit:

- obvious MEC areas of interest;
- location of buildings and old building foundations;
- current land use;
- local emergency support, such as police, fire, and emergency response;
- terrain and vegetation conditions; and
- photographs of areas of interest.

Site Visits

Observing safety requirements is the most important part of participating in any site visit to a potential MRS.

The visit party should always be kept to a small group; however, some members of the MR HRR team may be allowed to participate in the site visit for the following reasons:

- One or more community members discovered the potential MRS, and their presence is required to direct the site visit party to the potential contaminated areas.
- Members of the MR HRR team can help lend credibility to the findings of the site visit party by independently documenting site conditions.
- The landowner of a FUDS may want to participate in the site visit.

This site information should be recorded and used in the development of the preliminary CSM and to support the planning for any future site work.

3.4 Developing an MR HRR Work Plan

The various DoD military services may vary in their approach to planning for MR HRRs. In the case of the U.S. Navy, initial MR HRR planning takes place as part of the planning for the PA because this is when the Navy performs its initial formal MR HRR data-gathering effort. USACE uses a standardized plan for a FUDS initial ASR investigation, followed by any additional historical research necessary as part of a PA or an EE/CA investigation. The PA or EE/CA plans should contain a section on MR HRR that is specific to the MRS being investigated.

An important aspect of developing an adequate MR HRR plan is to identify the potential data sources likely to contain information pertaining to the specific MRS being investigated. Planners should also consider the type of military munitions-related activities known or suspected to have been conducted at the MRS and recognize that the uses may have changed over time. Determining the type of military munitions-related activities or other military activities will guide the records search. For example, detailed munitions storage records may identify lot numbers, quantities, the date of logistics actions (e.g. receipt, issue, transfer), and the destination of shipments. These records may help to verify the disposition of munitions that were at the site. Appendix B lists potential sources (DoD, other federal government, local government, and private) of MR HRR information that should be considered for inclusion in the MR HRR plan when relevant to a specific MRS. Appendix C lists archival record groups used by the National Archives and Federal Records Centers.

One federal government source of information worthy of specific note is the USACE Topographic Engineering Center (TEC) in Alexandria, Virginia. This facility has access to government historical and current aerial photography and the experts required to locate and analyze it. The TEC is an operational unit that analyzes photos in support of the U.S. military and therefore is not an archive per se. However, the TEC has accepted funding to perform historical aerial photo acquisition and analysis in the past, and its work has resulted in significant savings in time and funding through the accurate documentation of MRSs.

Because the level of documentation of military munitions-related activities varies, MR HRRs on sites that lack complete documentation of these activities often benefit from information obtained during personal interviews. Interviewees are often genuinely interested in passing on the information they have, and efforts to contact them, including contacting local veterans organizations and requesting their assistance on veterans and project Web sites, can be worthwhile. The interviewer should try to gauge the usefulness of the person being interviewed. It is also helpful to record or tape interview for the record. Information gathered from personal interviews should be augmented with other data sources, if available. Interviews with World War II veterans have been a

Personal Interviews

A World War II veteran recently came forward and expressed willingness to discuss his knowledge of the use of munitions-related activities on a FUDS on a remote Alaskan island. A personal interview with the USACE St. Louis District resulted in identifying a previously unknown potential chemical warfare material burial site.

valuable source of information for numerous FUDS projects. It should be noted that firsthand knowledge, particularly of military munitions- and training-related activities that occurred in preparation for WWII and the Korean War, is becoming hard to obtain.

Other methods of soliciting information from persons with knowledge of the site's past use include hosting a public open house near the MRS, placing notices in local publications, setting up a Web site (or posting a notice on an existing state or city Web site) with an e-mail point of contact, and operating a toll-free telephone number. All of these information sources are potentially applicable and may produce important information regarding a specific MRS.

Finally, personnel involved in overseeing or managing a munitions response should be aware of the potential importance of previously collected site information. Some site characterization efforts have ignored or not adequately considered site information developed by prior investigative efforts. As the national DoD effort to a complete munitions response inventory continues, it may not be unusual to find MRSs that have undergone some previous munitions response action, including investigation. While data from previous investigations can be a good source of information for an MR HRR, there is the potential that the previous sources are not accurate. Therefore, the information should be reviewed to verify the accuracy of the results. If possible, the raw data should be used in this review.

In the case of FUDS, non-DoD entities, potential land developers, and others may have conducted investigations of which DoD is not aware. All members of the MR HRR review team can make a significant contribution to the MR HRR by contributing knowledge of the local area.

3.5 Developing MR HRR Data Quality Objectives

The data collection process needs to be structured to achieve the desired results. EPA has developed a seven-step process for developing DQOs that can be applied to MR HRR planning to help guide this process.

EPA's seven-step process for developing DQOs, followed by the potential applicability of each step to an MR HRR, are as follows:

- 1. State the problem: Introduces the need for conducting an MR HRR.
- 2. Identify the decisions: Identifies the decisions that the MR HRR data is needed to support.
- 3. Identify inputs to the decision: Identifies data needed to support the decisions from Step 2.
- 4. Define the study boundary: Places limits on the study to keep it focused on the needed data. Study limits may include the physical boundaries of the site, the years the site had military munitions involvement, or identifying a specific site within an overall facility that is being targeted for study.
- 5. Develop decision rules: Identifies how decisions regarding sources of MR HRR data will be made and the person or group responsible for making these decisions.
- 6. Specify tolerance limits on error: This step is more applicable to acquiring hard data such as laboratory analysis of groundwater; however, it can be used in the MR HRR planning process to state that all historical data within the parameters identified in Step 4 above will be included in the MR HRR archive file regardless of its apparent importance.
- 7. Optimize sampling design: States the methods for conducting the MR HRR and archiving the data.

Thus, the DQO process can be applied to provide order and structure to the MR HRR planning process.

3.5.1 MR HRR Quality Control

Establishing a good quality control (QC) program is an important element in any successful MR HRR. This ensures that decision makers have high-quality data on which to base their decisions and demonstrates to stakeholders that each phase of the munitions response is meeting established objectives. This munitions response "QC foundation" should be started in the planning stages for the MR HRR.

Because the details of developing a QC program can be fairly complex, it is best to have someone trained in QC involved with the establishment of the MR HRR QC program.

U.S. Navy Automated Quality Assessment Program System (AQAPS)

U.S. Navy munitions responses should employ AQAPS, which was developed to capture quantifiable data from various sources in a usable, repeatable, and verifiable format. It incorporates the EPA DQO development process and includes question sets to guide the user in the development of project DQOs. AQAPS has several different modules designed to provide structure to the munitions response, including MR HRR, and its use should support stakeholder confidence by providing a transparent measure of project success.

QC planning for MR HRR may include the following processes:

1. Develop a standardized data management form for cataloging MR HRR information. This form should be completed for every data item reviewed for inclusion in the munitions response database and form a permanent record of the review, collection, archiving, and QC checks on the data. A copy of the data item (for example, a map, report or personal interview) can be attached to the form. Figure 3-1 shows a sample standardized MR HRR data form; Appendix D includes a full-page form.

	RR Data Management Form
Date:	
Data Item Number:	
· · · · · · · · · · · · · · · · · · ·	Copy Attached: Yes No
Data Source:	Archivist Name:
	QC Name:
Summary of the Data:	

Figure 3-1. Sample MR HRR project data management form.

- 2. Develop a system for rating the quality of each data item added to the MR HRR archive to help subsequent data reviewers recognize the relative potential confidence that should be attributed to the data item. Simple designators of "high," "medium," and "low" can be used to designate the data quality:
 - High quality: Verifiable data source such as a document, map, or personal interview with supporting documentation.
 - Medium quality: Written records, without the original source, or personal interviews where several interviewees provide similar accounts.
 - Low quality: Original data source formerly verifiable but no longer available (for example, recollections of lost documents and maps) or personal interviews, without backup documentation or with contradictory documentation.
- 3. Maintain a master log of all data items added to the project archive. Each data item should be assigned a data item number, and this data item number should be recorded on the data management form and on the master data log.
- 4. Establish a regular schedule of data QC checks. At minimum, the assigned QC representative should periodically inspect the data archive to ensure that each data item has an assigned data item number, the data management form is completely and properly filled out, the proper quality rating has been assigned, and the data item is recorded on the master data log.

3.5.2 Establishing a Data Archive

One of the critical MR HRR planning decisions concerns the establishment of a data archive for the MRS. Two primary methods of archiving data have proven successful. The selection of the archive method should be based on how the archive data will be used.

The simplest data archive method is to compile hard-copy documents and records in files or binders. This archive method works best for sites with small, manageable amounts of data, including small MRSs that were not in use for a long period of time.

Larger MR projects can quickly amass a large quantity of data that can become difficult to manage and access using a hard-copy file system. Consequently, the majority of MR HRRs in the future are likely to use a geographic information system (GIS) to catalog and manage the data. In addition to serving as an easily accessible data archive, GIS databases and maps can also serve as an excellent public outreach tool for communicating with stakeholders.

The term "GIS" means different things to different people, and there are various commercial components available today in the information technology (IT) marketplace. Nevertheless, most users of GIS consider it to be an integrated IT toolset that applies some or all of the following components to produce a usable, geospatially referenced system for a specific customer's needs:

• computer-aided design and draw (CADD),

- automated mapping,
- Global Positioning System (GPS) data,
- database architecture, and
- remote sensing data.

A useful GIS can incorporate various data sets in a computerized geographically integrated system, enabling project decision makers to submit different queries to the system and receive the appropriate data. An example query would be as follows: "Select all archived firing orders for a specific firing range during the period 1949–1955." A properly designed system would be able to produce all of the archived data meeting those specifications.

MR HRR data within a GIS may be made accessible to the public via a public access information terminal or the Internet. A popular way to configure a public access information terminal has been to use a facility map as a base layer with a drop-down menu of additional

The Camp Hale GIS will be used to coordinate and document munitions cleanup activities at Camp Hale, Colorado. It will store all information relevant to cleanup activities at Camp Hale:

- · physical site data,
- · historical usage data,
- current survey data,
- · analysis results, and
- project status information.

The GIS will serve as a centralized repository for all project data and will include customized tools to facilitate data acquisition and analysis. The GIS is designed to facilitate and coordinate access to the database records via the Internet using an interactive map interface. Internet access to the data will be provided at varying levels of access privilege to project managers, stakeholders, and the general public.

available data layers that can be drawn on top of the base layer. However, this approach may be difficult in the future because of the development of Homeland Security requirements.

For the purposes of MR HRR planning, the project decision makers should evaluate the MR HRR's data archiving, data management, and data presentation needs to design an adequate GIS.

3.6 Developing a Preliminary Conceptual Site Model

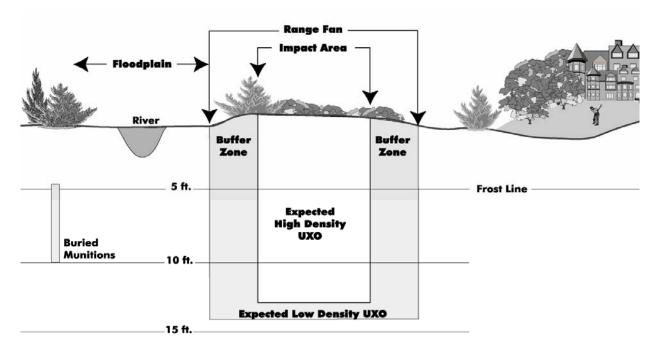
A conceptual site model is a method of organizing, displaying, and using site data that facilitates developing the hypothesis for the site history/status and drawing logical conclusions about the site. At this early stage of the munitions response, the preliminary CSM should contain all known information on site use, concentrating on the delivery mechanism whereby the suspected MEC was placed in its current location.

The preliminary CSM can be used to begin to organize and apply the site data. For example, if the site is known to have been a munitions manufacturing plant, the subsequent site investigation work will concentrate on looking for evidence of explosives residues in real property (e.g., manufacturing buildings, internal and external piping and sewer systems, and sumps) of settling lagoons, and of open burn and open detonation (OB/OD) areas, all of which can be expected to be found on former munitions manufacturing sites.

On the other hand, if the site is known to have been a range used for artillery training, subsequent site investigations will concentrate on looking for evidence of the type of munitions associated with the delivery system used. These would include, but are not limited to the

following: impact areas and their associated safety zones, target areas, firing points, firing fans and munitions storage pads. In addition to munitions manufacturing facilities and ranges, other potential locations at which munitions-related activities could have occurred include, but are not limited to, the following: live training or maneuver areas, explosive ordnance disposal (EOD) ranges, demilitarization facilities, and munitions storage areas, and munitions transfer points (e.g., truck and rail yards).

An example of a preliminary CSM for an artillery range should consist of a tabular and/or a graphic representation of the suspected site characteristics and should also include other known features of the site, including the terrain, vegetation, geology, and hydrology of the site. The preliminary CSM may also contain data on site access and receptors that may come in contact with the MEC and MC if this information is known. Figure 3-2 shows a preliminary graphic CSM for an example artillery range. Table 3-1 shows an example of a tabular CSM.



← Groundwater Direction

Figure 3-2. Preliminary graphic CSM for an example artillery range. (Source: *Handbook on Management of Unexploded Ordnance at Closed, Transferred and Transferring Ranges (Interim Final)* (EPA 2002).

The preliminary CSM should be refined whenever new data is discovered about the site that adds to or alters the current knowledge and understanding of the site. Revision of the CSM is a process that continues throughout the munitions response until the response is complete.

Table 3-1. Example of tabular CSM data

MEC- related activity	Primary source (area of potential concern type)	Primary release mechanism	Expected MEC contamination	Secondary source
Artillery range	Firing point	Mishandling, loss or burial;	Unfired (fuzed or unfuzed) munitions,	Munitions constituents (MC)
		excess propellant burn area; burial	discarded military munitions	
	Buffer zone	Firing	UXO	MC
		Burial	UXO	MC
	Impact area	Firing	UXO	MC

4.0 CONDUCT THE RESEARCH

Once an adequate plan has been developed, the next phase of conducting an MR HRR is implementing the plan. Technical team members should investigate the identified archival repositories and document and archive their findings as outlined in the work plan. Examples of some specific methods for proper implementation of the research phase of the MR HRR plan are as follows:

- The researchers' mission is to find all of the relevant data available during the MR HRR. The
 - importance of each data item is determined during the data analysis phase that takes place as the MR HRR report is assembled.

• Encourage researchers to keep an open mind and to look for leads to other sources of archival information. One document can sometimes reference additional sources of information not originally selected for inspection. Researchers should note such instances so that the referenced documents can be added to the source list.

 Consider assigning an experienced researcher to oversee the archive searches. The larger archive organizations, such as the National Archives system, have a specific procedure for accessing their documents that must be requested ahead of time. Experienced researchers are familiar with the system and can provide realistic time estimates for accessing the historical records and completing the research.

Searching at the U.S. National Archives and Records Administration

- Contact an archivist with the Archival Research Program. Each archivist has a specialty area.
- Records requests must be submitted in advance, although they can be submitted the same day as your visit.
- Archivists pull records at specified times during the day.
- For more information, visit the Archival Research Program, U.S. National Archives and Records Center Program Web site: http://www.archives.gov/index.html
- Researchers should track the time spent investigating each information source.
 Documentation of the time spent at each information source provides an indication of the level of effort exerted in researching that source.
- Assign a person experienced in dealing with the public to perform personal interviews. The
 amount of information acquired from personal interviews can be limited by the relationship
 between the interviewer and the interviewee. In addition, the interviewer should be able to
 address issues related to potential legal liability on the part of the person being interviewed
 for past actions.
- Site maps and photos are helpful to identify specific areas where munitions-related activities took place, and the interviewer should have them available during personal interviews.

• Consider conducting a second personal interview with potentially valuable interviewees on the MRS if necessary. Visits to the MRS by knowledgeable persons have triggered additional recollections that have yielded valuable information.

Frequent communication during the data-gathering stage can help ensure completeness of the MR HRR. For example, new information and leads to new information should be briefed to the project team, through whatever communication vehicles were identified at the time the team was formed. This communication can clarify the need to follow up on leads during the data-gathering stage. Again, good communication can help with the success of the project throughout.

All persons involved in the MR HRR should understand that the accumulation and analysis of historical research is a continuous process. It would be best if all information relevant to an MRS could be acquired, archived, analyzed, and used all at once at the beginning of the munitions response; however, this is not a reasonable expectation. MR HRR team members should be sensitive to new sources of historical information that should be addressed in the MR HRR.

New Historical Information

During the BRAC closure of Adak Island, Alaska, an archival document describing the location of 29 defensive minefields was discovered well after the remediation effort had begun. The Navy recognized the potential importance of this new information and, in consultation with stakeholders, developed a plan to investigate the suspected minefields.

The site inspections demonstrated that the minefields were never emplaced and that the document was a defensive plan that was never implemented. However, the Navy still achieved cost savings from this historical discovery because discovery of this document after site closure would have required additional site work to investigate the suspected minefields. Since this information was discovered prior to closure, it was a simple and relatively inexpensive matter to add the investigation of the suspected minefields to the site investigation work already planned.

5.0 ANALYZE AND INTERPRET THE DATA

Once MR HRR data collection and archiving are completed or significantly under way, it is appropriate to review the archived data for the purpose of drawing conclusions about the MRS that will help guide decisions about the munitions response. For smaller MRSs, this process may involve representatives from several agencies reviewing the hard-copy MR HRR report. This can be a daunting and inefficient task on complex MRSs. In this case, the efficiency and quality of the process can be improved by using a GIS archive system as described in Section 3.

5.1 Reviewing the Data

Regardless of the archive system used, data reviewers look for important data items relevant to understanding past uses of the site. Table 5-1 shows examples of these key data items and their relevance to the subsequent decision-making process.

Table 5-1. MR HRR data items and their relevance

Data item	Relevance
EOD response report	Indicates the type of munitions potentially present and shows where and when EOD personnel conducted a munitions or explosives
	emergency response.
Firing order	Authorization for unit commanders to conduct live-fire training.
	Provides the date and location of range use and the type and amount
	of military munitions used.
Munitions storage	Records stockpile actions (e.g., receipt, issue, shipment, destruction)
record	and movement of munitions on records such as Form 4508.
Facility map	Frequently shows the location of training areas, firing ranges, magazines, and OB/OD sites, munitions-related facilities, etc.
Command and unit	All services require individual units to write yearly histories that can
history	contain valuable training information, including the dates and
	location of live-fire training or testing.
Aerial photograph	When analyzed by a professional, aerial photographs from
	successive years can form a record of changing land use.
	Experienced analysts can frequently identify firing points, target
	impact areas, magazine storage areas, and OB/OD areas.
Personal interview	Can provide firsthand knowledge of the location and dates of
	military munitions-related activities. Whenever possible,
	information derived from personal interviews should be verified
	with other sources.
Newspaper article	Frequently covers major training activities and troop movements.
(installation and local)	
Land transfer record	Helps determine the use of the property after its transfer from DoD
(particularly for FUDS)	control.
Weather record	May indicate likelihood that MEC will surface over time by frost
	heave, erosion, etc. Can also help determine the best time for site
	investigations.

Data item	Relevance
Topography and vegetation data	Assists future planning of the required munitions response actions.
Geology data	Helps determine the most appropriate technologies for use at the MRS.
Surface water, wetland, endangered species and cultural resource	Assists future planning of the required munitions responses, particularly site characterization. Also helps to identify potential receptors likely to be impacted that can be included in the CSM
Groundwater data	Helps address potential groundwater contamination from MC if that is a potential concern at the site.

When data reviewers use the archived information in the MR HRR, they will be able to create an accurate picture of the military munitions—related activities that occurred at the site. This can be analyzed to determine the type of expected MEC at various sites, general condition and distribution (surface and subsurface), and other relevant factors (endangered species, terrain, vegetation, etc.) during subsequent munitions response activities.

Depending on the amount of data, an individual or a small team will review the archived information. They should identify, either in the GIS or on the hard-copy data management forms, the relevant data items to be referenced in the MR HRR report.

5.2 Gap Analysis

The data analysts should also look for data gaps that create uncertainties about the completeness of the MR HRR archive. Examples of data gaps that should be identified are as follows:

- Missing aerial photos from times of known significant military munitions activity.
- No data on range usage during a time of suspected significant military munitions activity.
- Missing documentation of known activities. For example, EOD incident reports are not found, even though there is validated evidence that an EOD incident or EOD activities occurred at the site.
- Munitions or old firing points observed at the site, but records do not show that these munitions or firing points were used. Data gaps related to the munitions and firing point are the number and type of munitions used, locations of all firing points, locations of impact areas, and the types of use (training, testing, maneuvers, demilitarization, etc.).

The data analysts should identify these missing data gaps and note them on the data management forms. This step will ensure that this missing information is addressed in the MR HRR and during development of the CSM. It will also enable listing historical data that may be pursued in the future.

5.3 Uncertainty Analysis

After review of the data and identification of missing data elements, data analysts can estimate their confidence in the accuracy and completeness of the archived MR HRR data. To perform the

uncertainty analysis, the data analysts can review the "data quality" determination (high, medium, or low) documented on the data management forms. MR HRR data consisting of predominantly high-quality data items result in a relatively high level of confidence in the decisions based on the MR HRR. Minimal or unimportant data gaps will further bolster confidence. The data analysts should include this uncertainty analysis in the MR HRR report as a qualitative discussion of the overall uncertainty of the MR HRR report along with specific discussions of the uncertainty of any critical aspects of the research. For example, if a specific interview was critical to the research, the quality of the particular interview may warrant separate discussion.

5.4 Peer Review

The project team should consider providing selected data items to outside experts for peer review. This peer review may serve to add expertise to the data analysis process that is missing from the internal capabilities of the project team. For example, if historical aerial photos are found in the archives that appear to possibly contain significant information that will benefit the MR HRR, the project managers should consider bringing an expert in historical photo analysis into the project to provide this specialty expertise. A Technical Advisory Team at the USACE Ordnance and Explosives Center for Expertise reviews all USACE ASRs that recommend further action.

5.5 Updating the Conceptual Site Model

One of the best tools for applying and visualizing all of this new site information is the CSM. As described in Section 3, project managers will have developed a preliminary CSM using whatever information was known about the MRS during MR HRR planning. The project managers can now update the CSM using the new MR HRR data, concentrating on identifying and documenting the important CSM elements such as

- known munitions-related activities,
- primary source and delivery methods for munitions,
- type of expected MEC,
- secondary sources (migration) of MEC or MC, and
- MEC and MC exposure pathways and receptors

The revised CSM and the selected relevant MR HRR data items can then be used to develop a report of the MR HRR as described in the next section.

6.0 REPORT THE RESULTS

The results of documenting/archiving the MR HRR and analyzing the data are reported in the appropriate document depending on the regulatory process being followed, usually an ASR in the case of FUDS or a PA in the case of a BRAC or active facility MRS. The DoD component responsible for the MRS usually prepares the report, which is reviewed by the MRS project team prior to finalization. In the case of FUDS, the USACE Engineering and Support Center, Huntsville, Alabama, frequently has its St. Louis and Rock Island Districts review the report.

A typical organization for the MR HRR report is as follows:

- 1.0 Introduction
 - 1.1 Authority
 - 1.2 Subject
 - 1.3 Purpose
 - 1.4 Scope
 - 1.5 Project Team
- 2.0 Previous Investigations
 - 2.1 Responsible Service Investigations
 - 2.2 Other Investigations
- 3.0 Site Description
 - 3.1 Land Usage
 - 3.2 Climatic Data
 - 3.3 Geology and Soils
 - 3.4 Hydrology
 - 3.5 Ecology
 - 3.6 Demographics
- 4.0 Historic Munitions-Related Activities
 - 4.1 Historic Site Use Summary
 - 4.2 Review of Munitions-Related Records
 - 4.3 Summary of Interviews
 - 4.4 Aerial Photo Interpretation and Map Analysis
- 5.0 Real Estate
 - 5.1 Confirmed DoD Ownership
 - 5.2 Potential DoD Ownership
 - 5.3 Past Ownership Other than DoD
 - 5.4 Present Ownership
- 6.0 Report of Site Visit Inspection
- 7.0 Evaluation of Site Information
- 8.0 Evaluation of the Presence of MEC
 - 8.1 Evaluation of the Presence of MEC
 - 8.2 Data Gap Analysis
 - 8.3 Data Uncertainty Analysis
- 9.0 Technical Data on Suspected MEC
- 10.0 Conclusions and Recommendations

Appendices include references; glossary and acronyms; text and manuals; reports and studies; letters, memorandums, and miscellaneous items; real estate documents; newspapers and journals; interviews; current site photographs; historic site photographs; and historic maps and drawings.

Reviewing the MR HRR Report

MR HRR review team members should receive a draft version of the MR HRR report for review and comment prior to its finalization. The team should consider the following when conducting their review to determine the report's completeness and validity:

- Have the appropriate archives been thoroughly checked? Although not all of the sources of
 information listed in Appendix B need to be researched for each MRS, a reviewer of the MR
 HRR report should include checking to ensure regional and local sources were also
 adequately investigated.
- Have the correct record groups (Appendix C) been adequately researched? If a negative response is received from the National Archives system regarding a site, the record groups inspected should be examined to see whether the information is possibly located elsewhere within the system. For example, the review team should be suspicious of the adequacy of the MR HRR if the site is a former Air Force facility and Record Group 18 (Records of the Army Air Corps) have not been researched. Many Air Force facilities were formerly Army Air Corps bases, which warrants search of Record Group 18 for relevant information.
- Have adequate efforts been made to contact personnel that have worked or been stationed at the site? Personal interviews can be extremely valuable sources of information that are frequently overlooked.
- Are copies of the source documents referenced, available, and attached to the MR HRR? If so, questions can frequently be answered by referring to the original document that was the source of the statement or conclusion in question. GIS is an efficient way to arrange for reviewers and users of the MR HRR report to access the referenced archived data item.
- Is QC adequately addressed in the document?
- Have questions about classified information been addressed?
- What were the results of the initial site visit, and is another site visit needed now that the report is complete?

MR HRR document reviewers may want to develop a checklist of items to review prior to reviewing the MR HRR document. This may help guide the review process and maintain consistency among multiple reviewers. Appendix E is a sample MR HRR review checklist.

7.0 REFERENCES

- DoD (U.S. Department of Defense). 1998. *Unexploded Ordnance (UXO) Clearance, Active Range UXO Clearance, and Explosive Ordnance Disposal (EOD) Programs*. Washington, D.C.: Office of the Under Secretary of Defense (Acquisition and Technology).
- DoD. 2001. Munitions Action Plan: Maintaining Readiness through Environmental Stewardship and Enhancement of Explosives Safety in the Life Cycle Management of Munitions. Operation and Environmental Executive Steering Committee for Munitions (OEESCM).
- DoD. 2003. Conceptual Site Models for Ordnance and Explosives (OE) and Hazardous, Toxic, and Radioactive Waste (HTRW) Projects, EM 1110-1-1200. Washington, D.C.: Department of the Army.
- DoD and EPA (U.S. Environmental Protection Agency). 2000. Management Principles for Implementing Response Actions at Closed, Transferring, and Transferred (CTT) Ranges, Interim Final.
- EPA. 2002. Handbook on the Management of Ordnance and Explosives at Closed, Transferring, and Transferred Ranges and Other Sites (Interim Final).
- EPA Federal Facilities Restoration and Reuse Office. 1999. "EPA Issues at Closed, Transferring, and Transferred Military Ranges," April 22 letter to Deputy Under Secretary of Defense (Environmental Security).

Online Sources of Additional Guidance

- U.S. Army Corps of Engineers Engineering and Support Center Ordnance and Explosives Mandatory Center of Expertise and Design Center http://www.hnd.usace.army.mil/oew/index.asp
- U.S. Department of Defense, Washington Headquarters Services Communications and Directives Directorate, Directives and Records Division http://www.dtic.mil/whs/directives
- U.S. Department of Defense Environmental Cleanup (reports, policies, general publications, BRAC information and community involvement) http://www.dtic.mil/envirodod/
- U.S. Department of Defense Explosives Safety Board (DDESB) http://www.ddesb.pentagon.mil
- U.S. Department of Defense Office of the Deputy Under Secretary of Defense (Installations and Environment) http://www.acq.osd.mil/ens/

U.S. Environmental Protection Agency Federal Facilities Restoration and Reuse Office http://www.epa.gov/swerffrr/

U.S. Environmental Protection Agency Office of Solid Waste RCRA, Superfund and EPCRA Call Center http://www.epa.gov/epaoswer/hotline/index.htm

Guidance Documents

- U.S. Army. 1998. Environmental Restoration Programs Guidance Manual.
- U.S. Army Corps of Engineers, Engineering and Design Ordnance and Explosives Response, Ordnance and Explosives Response, EP 1110-1-18, April 24, 2000.
- U.S. Army Corps of Engineers, Engineering and Design Ordnance and Explosives Response, Ordnance and Explosives Response, EM 1110-1-4009, June 23, 2000.
- U.S. Department of Defense, Office of the Under Secretary of Defense (Acquisition and Technology). 1994. Finding of Suitability to Transfer for BRAC Property.
- U.S. Department of Defense, Office of the Under Secretary of Defense (Acquisition and Technology). 1997. Responsibility for Additional Environmental Cleanup after Transfer of Real Property.
- U.S. Department of Defense, Office of the Deputy Under Secretary of Defense (Installations and Environment). 2001. *Management Guidance for the Defense Environmental Restoration Program*.
- U.S. Department of Defense and U.S. Environmental Protection Agency. 1999. *The Environmental Site Closeout Process Guide*.
- U.S. Environmental Protection Agency. 1988. CERCLA Compliance with Other Laws Manual, Interim Final.
- U.S. Environmental Protection Agency. 1998. EPA Guidance on the Transfer of Federal Property by Deed Before All Necessary Remedial Action Has Been Taken Pursuant to CERCLA Section 120(h)(3).
- U.S. Environmental Protection Agency. 1993. Conducting Non-Time-Critical Removal Actions Under CERCLA. PB93-963402.
- U.S. Environmental Protection Agency. 1999. *Guide to Preparing Superfund Proposed Plans, Records of Decision, and Other Remedy Selection Decision Documents*. PB98-963241.

- U.S. Environmental Protection Agency. 2000. *Institutional Controls and Transfer of Real Property Under CERCLA Section* 120(h)(3)(A), (B) or (C).
- U.S. Environmental Protection Agency. 2000. *Use of Non-Time-Critical Removal Authority in Superfund Response Actions*.

Statutes and Regulations

Base Realignment and Closure Act (BRAC), Comprehensive Environmental Response, Compensation, and Liability Act (CERCLA), 42 USC §9601 *et seq*.

Defense Environmental Restoration Program, 10 USC §§2701–2708 and §2810.

Military Munitions Rule: Hazardous Waste Identification and Management; Explosives Emergencies; Manifest Exception for Transport of Hazardous Waste on Right-of-Ways on Contiguous Properties; Final Rule, 40 CFR §260 et seq.

National Oil and Hazardous Substances Pollution Contingency Plan (NCP), 40 CFR §300 et seq.

Resource Conservation and Recovery Act (RCRA), 42 USC §6901 et seq.

- Superfund Implementation, Executive Order (EO) 12580, January 13, 1987 and EO 13016, Amendment to EO 12580, August 28, 1996.
- U.S. Department of Defense, DoD Directive 6055.9-STD, Ammunition and Explosives Safety Standards, July 1999.
- U.S. Department of Defense Explosives Safety Board, 10 USC §172.
- U.S. Department of Defense Instruction (DODI) 4715.7, Environmental Restoration Program, April 22, 1996.

APPENDIX A

Acronyms

ACRONYMS

AQAPS Automated Quality Assessment Program System

ASR Archive Search Report

BRAC Base Realignment and Closure

CADD computer-aided design and draw

CERCLA Comprehensive Environmental Response, Compensation and Liability Act

CFR Code of Federal Regulations

CSM conceptual site model

DDESB Department of Defense Explosives Safety Board DERP Defense Environmental Restoration Program

DMM Discarded Military Munitions DoD (U.S.) Department of Defense DOE (U.S.) Department of Energy

DQO data quality objective

ECOS Environmental Council of the States EE/CA Engineering Evaluation/Cost Analysis

EO Executive Order

EOD explosive ordnance disposal EPA Environmental Protection Agency

EPIC Environmental Photographic Interpretation Center

ERDC-TEC Engineer Research and Development Center—Topographic Engineering Center

ERIS Environmental Research Institute of the States

ESS Explosive Safety Submission

FS Feasibility Study

FUDS Formerly Used Defense Site

GIS geographic information system
GPS Global Positioning System

HRR Historical Records Review

IRP Installation Restoration Program

IT information technology

ITRC Interstate Technology & Regulatory Council

MC munitions constituents

MEC munitions and explosives of concern

MMPEH Material Potentially Presenting an Explosive Hazard

MMRP Military Munitions Response Program

MR munitions response

MRA Munitions Response Area

MR HRR Munitions Response Historical Record Review

MRS Munitions Response Site

NCP National Contingency Plan

NIMA National Imagery and Mapping Agency

OB/OD open burning/open detonation OE ordnance and explosives

OEESCM Operation and Environmental Executive Steering Committee for Munitions

OEW ordnance and explosive waste ORS ordnance and related scrap

PA Preliminary Assessment

QC quality control

RAB Restoration Advisory Board

RCRA Resource Conservation and Recovery Act

RFA RCRA Facility Assessment RFI RCRA Facility Investigation RI Remedial Investigation

RI/FS Remedial Investigation/Feasibility Study
RMIS Restoration Management Information System

ROD record of decision

SI Site Inspection

TEC (USACE) Topographic Engineering Center

TSCA Toxic Substances Control Act

USACE U.S. Army Corps of Engineers

UXO unexploded ordnance

APPENDIX B

Potential MR HRR Information Sources

POTENTIAL MR HRR INFORMATION SOURCES

DoD Information Sources

- Air Force Historical Research Agency, Maxwell Air Force Base, AL http://www.maxwell.af.mil/au/afhra/
- Defense Environmental Network & Information Exchange https://www.denix.osd.mil/
- Defense Environmental Restoration Program—Formerly Used Defense Sites (DERP-FUDS), http://www.lrb.usace.army.mil/derpfuds/
- Defense Supply Center Richmond, Richmond, VA http://www.dscr.dla.mil/
- Defense Technical Information Center http://www.dtic.mil/
- Defense Visual Information Center http://www.dodmedia.osd.mil/dvic/index.htm
- Department of Defense Publications Archive www.defenselink.mil/pubs/archive.html
- DoD Explosives Safety Board (DDESB) http://www.ddesb.pentagon.mil/
- Explosive ordnance disposal detachments at nearby military facilities
- National Imagery and Mapping Agency, Bethesda, MD http://www.nima.mil/
- Naval Construction Battalion Centers, Port Hueneme, CA http://www.ncbc.navfac.navy.mil/
- Naval Facilities Historian's Office, Port Hueneme, CA http://www.ncbc.navfac.navy.mil/cecmuseum/historian.htm
- Naval Historical Center, Washington, DC http://www.history.navy.mil/
- U.S. Air Force Safety Center, Kirtland AFB, NM http://afsafety.af.mil/

 U.S. Army Center for Health Promotion of Preventive Medicine, Aberdeen Proving Ground, MD

http://chppm-www.apgea.army.mil/

- U.S. Army Center of Military History, Fort McNair, Washington, DC http://www.army.mil/cmh-pg/
- U.S. Army Soldier and Biological Chemical Command http://www.sbccom.army.mil/about/sbccom.htm
- U. S. Army Corps of Engineers District Offices http://www.usace.army.mil/where.html
- U. S. Army Corps of Engineers Office of History, Alexandria, VA http://www.hq.usace.army.mil/history/
- U.S. Army Corps of Engineers Topographic Engineering Center (TEC), Alexandria, VA http://www.tec.army.mil/
- U.S. Army Military History Institute, Carlisle, PA http://carlisle-www.army.mil/usamhi/
- U.S. Army Ordnance Museum, Aberdeen Proving Ground, MD http://www.ordmusfound.org/
- U.S. Army Safety Center, Fort Rucker, AL http://safety.army.mil/home.html
- U. S. Army Technical Center for Explosives Safety, McAlester, OK http://www.dac.army.mil/es/
- U.S. Army Technical Escort Unit Historical Office, Aberdeen Proving Ground, MD
- U.S. Army Test and Evaluation Command http://www.atec.army.mil/
- U.S. Army War College Library, Carlisle Barracks, PA http://carlisle-www.army.mil/library/
- U.S. Naval District, Washington, DC http://www.ndw.navy.mil/
- U.S. Naval Explosive Ordnance Disposal Technology Division, Indian Head, MD https://naveodtechdiv.navsea.navy.mil/

- U.S. Naval Ordnance Safety and Security Activity, Ordnance Environmental Support Office
- U.S. Naval War College Archives, Newport, RI http://www.nwc.navy.mil/
- U.S. Navy Safety Center, Naval Air Station, Norfolk, VA http://www.safetycenter.navy.mil/

Other Federal Government Information Sources

- Department of the Interior (DOI) http://www.doi.gov/
- Department of the Interior Bureau of Land Management http://www.blm.gov/
- Department of the Interior, U.S. Geological Survey (USGS) http://www.usgs.gov/
- Federal Geographic Data Committee (geographic information systems) http://www.fgdc.gov/
- General Services Administration http://www.gsa.gov/
- The Library of Congress, Geography and Map, and Prints and Photographs Divisions, Washington, DC http://www.loc.gov/
- U.S. EPA Environmental Photographic Interpretation Center (EPIC) http://www.epa.gov/nerlesd1/land-sci/epic/default.htm
- U.S. National Archives and Records Administration (NARA)
 <u>http://www.archives.gov/</u>
 National Archives at College Park, MD, Washington National Records Center Regional Records Services Facility (regional offices)
 National Personnel Records Center Military Branch, St. Louis, MO

State and Local Information Sources

- City and county clerk's office (court documents, fire and police records, civil and criminal indices, property suits, ownership and title, proven association with property, dates of original construction)
- Commercial property history
- Corporate records

- Local law enforcement offices
- Local libraries
- Local newspapers
- State and local historical organizations
- State government archives

Private Information Sources

- American Legion http://www.legion.org/
- Environmental activist groups
- LEXIS/NEXIS (for media search by keyword) http://www.lexis-nexis.com/
- Mining or forestry companies
- Veterans of Foreign Wars (VFW) http://www.vfw.org/
- Other veteran's organizations (good source for personal interviews)

APPENDIX C

Record Groups Used by the National Archives

	Archival Record Groups				
16	Records of the Department of Agriculture	Records of the Surgeon General's Office	237 Records of the Federal Aviation Administration		
18	Records of the Army Air Corps	121 Records of the Public Buildings Service	Records of the Office of War Mobilization and Reconversion		
26	Records of the U.S. Coast Guard	Records of the United States Marine Corps	Records of the General Services Administration		
30	Records of the Bureau of Public Roads	Records of the Agricultural 145 Stabilization and Conservation Service	270 Records of the War Assets Administration		
38	Records of the Office of the Chief of Naval Operations	153 Records of the Adjutant General (Army)	291 Records of the Federal Property Resources Service		
48	Records of the Department of the Interior	156 Records of the Office of the Chief of Ordnance	319 Records of Army-Intelligence		
49	Records of the Bureau of Land Management	Records of the Office of the Inspector General	Records of the Office of the Secretary of Defense		
52	Records of the Bureau of Medicine and Surgery	160 Records of Army Service Forces	Records of Interservice Agencies		
57	Records of the United States Geological Survey	162 Records of the Federal Works Agency	Records of the Headquarters Army Ground Forces		
69	Records of the Works Progress Administration	Records of the War Dept. Generals and Special Staffs	Records of US Army Commands, 1942-		
71	Records of the Bureau of Yards and Docks	168 Records of the National Guard Bureau	Records of Headquarters U.S. Air Force (Air Staff)		
72	Records of the Bureau of Aeronautics	175 Records of the Office of the Chemical Warfare Services	Records of US Air Force 342 Commands, Activities, and Organizations		
74	Records of the Bureau of Ordnance	177 Records of Chief of Arms	373 Records of the Defense Intelligence Agency		
77	Records of the Office of the Chief of Engineers	181 Records of the Naval Districts and Shore Establishments	Records of the US Army Continental Commands		
80	General Records of the Department of the Navy, 1798 - 1947	197 Records of the Civil Aeronautics Board	Records of US Army Commands, 1920-1942		
92	Records of the Office of the Quartermaster General	207 Records of the Housing and Home Finance Agency	Records of US Army Overseas 395 Operations & Commands 1898-1905		
107	Records of the Office of the Secretary of War	218 Records of the Joint Chiefs of Staff	Records of the Adjutant General's Office, 1917-		
111	Records of the Signal Corps	225 Records of Joint Army and Navy Boards	General Records of the Department of Navy, 1947-		

APPENDIX D

MR HRR Data Management Form

MR HRR Data Management Form

Data Item Number:
Project Name:
Data Source:
Data Location:
Date and Time of Document Inspection:
Copy Attached: Yes No
Data Quality: High Medium Low
Archivist Name:
QC Name:
Summary of the Data:

APPENDIX E

MR HRR Review Checklist

MR HRR Review Checklist

Yes	No	Checklist Item	
		1. Have the MRS's known years of operation been correctly identified?	
		2. Have the MRS's known uses been correctly identified?	
		3. Based on items #1 and 2 above, have the appropriate archived record sources been inspected?	
		4. Has an archive data management system (for example, the form included in Appendix D or a GIS database) been used to manage the individual archive data items?	
		5. If yes to #4, it is recommended that reviewers examine some individual data items to ensure that the original data is being managed adequately and is available for evaluation. Does this review of the data management system indicate adequate evaluation and management of individual data items?	
		6. Is there adequate outreach to potentially knowledgeable individuals (for example, through a Web site, interviews with former facility employees, contact with local veteran's organizations)?	
		7. Has a site historical photo analysis been conducted (if it is determined that this may provide useful information toward identifying specific locations of MEC contamination)?	
		8. Does the discussion of the site conditions seem accurate and adequate?	
		9. Does the discussion of historical munitions-related activities use adequately use the available archive data items to identify the type, amount and location of potential MEC?	
		10. Has a preliminary conceptual site model been developed to represent the suspected MEC contamination and its method of delivery and potential receptors?	
		11. Are the report's conclusions valid based on the historical evidence?	

Note: The reasons for "no" answers to the above questions should be investigated to determine which specific areas of the MR HRR are inadequate and how to improve them.

APPENDIX F

ITRC Contacts, Fact Sheet, and Product List

ITRC Contacts

Jim Austreng

California Dept. of Toxic Substances Control

8800 Cal Center Dr. Sacramento, CA 95812 jaustren@dtsc.ca.gov

Jim Dawson

Concurrent Technologies Corporation

999 18th St., Ste. 1615 Denver, CO 80202-2456 dawson@ctcgsc.org

Sue Gray

Sky Research, Inc.

445 Dead Indian Memorial Rd.

Ashland, OR 97520 Sue_gray@skyri.com

Aimee Houghton

Center for Public and Environmental

Oversight

1101 Connecticut Ave. NW, Ste. 1000

Washington, DC 20036-4374

aimeeh@cpeo.org

David Larsen

Utah Dept. of Environmental Quality

288 North 1460 West Salt Lake City, UT 84114 dlarsen@deq.state.ut.us

Richard Mach

Naval Facilities Engineering Command

1322 Patterson Ave., Ste. 1000

Washington, DC 20374 Richard.Mach@navy.mil

Christopher Maurer

Washington Dept. of Ecology

PO Box 47600 Lacey, WA 98504 cmau461@ecy.wa.gov Marshall Nay

Northrup Grumman Mission Systems

100 Sun Ave., Ste. 300, Rm. 406 S

Albuquerque, NM 87109 Marshall.Nay@ngc.com

Jim Pastorick

Geophex UXO, LTD

218 North Lee St., Ste. 304

Alexandria, VA 22314

geophexuxo@aol.com

Laurie Racca

California Dept. of Toxic Substances Control

8800 Cal Center Dr. Sacramento, CA 95812 LRacca@dtsc.ca.gov

Jennifer Roberts

Alaska Dept. of Environmental Conservation

555 Cordova St. Anchorage, AK 99501

Jennifer_Roberts@dec.state.ak.us

George Robitaille

U.S. Army Environmental Center

SFIM-AEC-PCT 5179 Hoadley Rd.

Aberdeen Proving Ground, MD 21010-5401

gerobita@aec.apgea.army.mil

Colonel John Selstrom

ODUSD (I&E)

3400 Defense Pentagon, Rm. 3E787

Washington, DC 20301-3400

john.selstrom@osd.mil

Nicole Sotak

California Dept. of Toxic Substances Control

1001 I St.

Sacramento, CA

nsotak@dtsc.ca.gov

Jeffrey Swanson
Colorado Dept. of Public Health and
Environment
Hazardous Materials and Waste Management
Division
4300 Cherry Creek Dr. South
Denver, CO 80246-1530
Jeffrey.Swanson@state.co.us

Dennis Teefy
U.S. Army Environmental Center
CSTE-DTC-AT-SL-F
400 Colleran Rd.
Aberdeen Proving Ground, MD 21005
dteefy@atc.army.mil

Cindy Turlington
Navy Munitions Response Program
Office of the Chief of Naval Operations
2211 South Clark Pl.
Rm. 718
Arlington, VA 22202
Turlington.Cindy@navy.mil

Bill Veith
U.S. Army Engineering and Support Center,
Huntsville
Attn: CEHNC-OE-CX
4820 University Pl.
Huntsville, AL 35816
william.d.veith@hnd01.usace.army.mil